

SKYWARD INDUSTRIES

Mapping our future, one flight at a time





The South Pacific Islands' Advanced Mapping Provider

Developers of the UAV industry in the South Pacific Islands

- Agricultural Vegetative Indexing & Health Monitoring
- 3D Mapping & Surveying
- Maritime and Fishery Surveillance



Agricultural Health Vegetative Mapping & Indexing

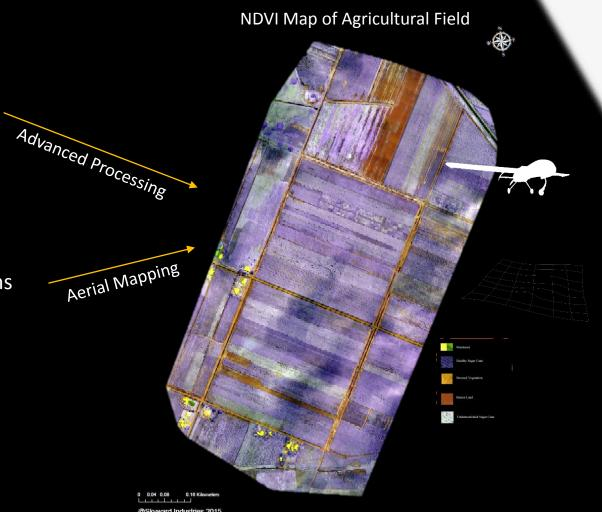
NDVI Normalized Difference Vegetation Index

Measures Plant health, stressed areas, pesticide vs non-pesticide usage and more

• Skyward UAV's, Manned Aircraft & Ground Remote Sensing systems

Different sophisticated onboard sensors used: RGB, NIR, Multispectral, Thermal, Portable Weather Station, Ground RTK systems etc...







Agricultural Health Applications

• Increase Agricultural Efficiency know where the problems are & what they are

Save Time, Money, and Assets

Portable and Interactive Agricultural Health Maps

Advanced Detection & Yield Management

Detect Stressed Vegetation - solve the problem before yielding

Calculate expected yields based on crop performance & health










Virtual Surveying

Survey vast areas from your desk!

- Terrain Analysis
- Contour Mapping (interchangeable intervals)
- Length, width, and area calculations
- Volumetric Calculations
- Cadastral maps
- 3D Master Plan Creations
- Landscape planning
- Project Progress Tracking



VOLUMETRIC CALCULATIONS DELL

Large reductions in development planning time

In .DXF and others

for architects and engineers



A New Meaning to

Forestry Management and Planning

(Existing Forests, planned forests, yielding, and more)


- Track Changes to Existing Forests
- New Forest Location Detection
- Terrain Suitability



Completely Virtualize Forests



3D City Visualization



Complete 3D City Re-construction

3-5cm accuracy and resolution

- Advanced City Planning & Management
- City Wide Virtual Survey Data

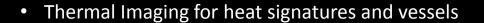


Maritime Surveillance

(Fisheries, coastal areas, pirating, environment, etc..)


ISR (Intelligence, surveillance and reconnaissance)

• 10x to 36x optical zoom capabilities



• IR (Infrared) – heat body detection for night operations

Wide range of platforms for different operations





Surveillance Network

(A smart surveillance system)

Large Defense Network of Unmanned Systems

→ Long Endurance and Live Data Range 150+km over 15h

Large Coverage to Trigger Targeted Authority Response

Saving response time, money and personnel



In collaboration with

Government International partners



<u>Info@skywardindustries.com</u> <u>www.SkywardIndustries.com</u>

Kabani Road Legalega,

Nadi Airport

Fiji Islands

+679 7225552

